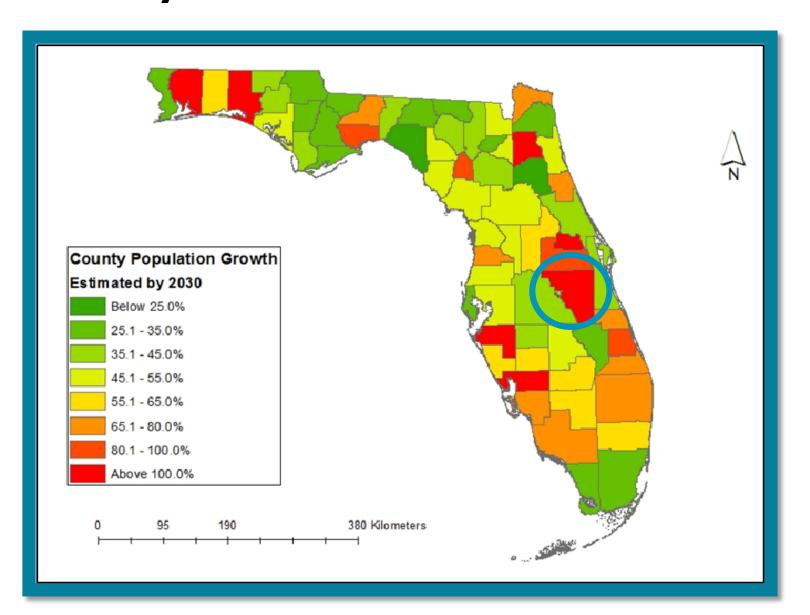


Low Impact Development Symposium in Osceola County

Krista Stump

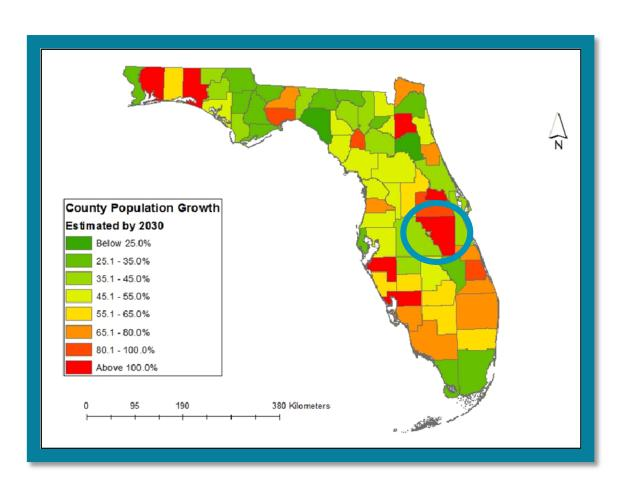
Natural Resources Extension Agent, UF/IFAS Extension Osceola County

Osceola County, Florida



37%

From 2010 to 2018: 37% increase in population (99,307 new residents)

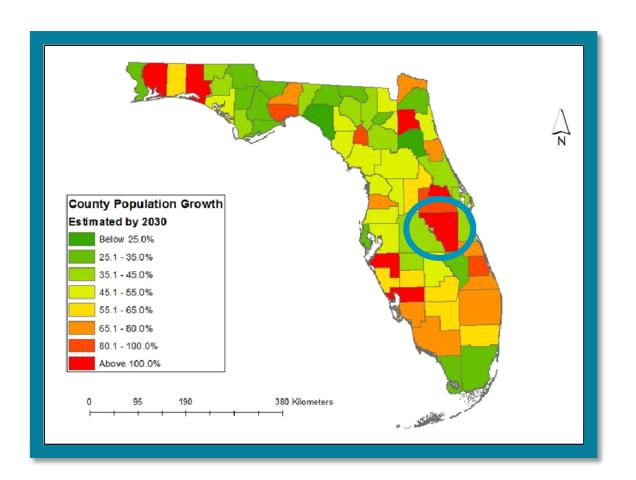


37%

From 2010 to 2018: 37% increase in population (99,307 new residents)

5th

This made Osceola the fifth fastest growing county in the United States since 2010.

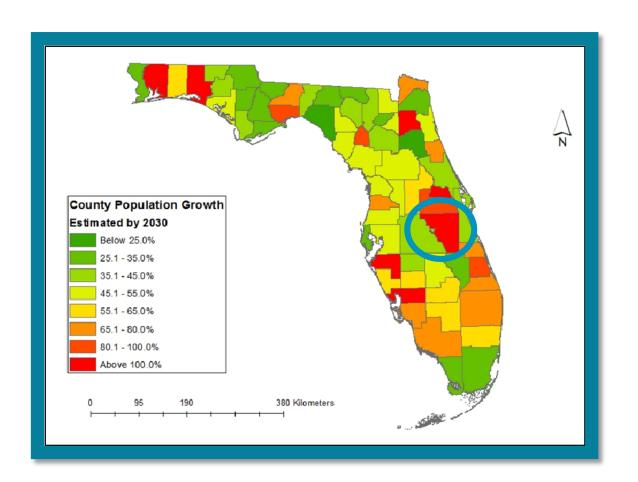


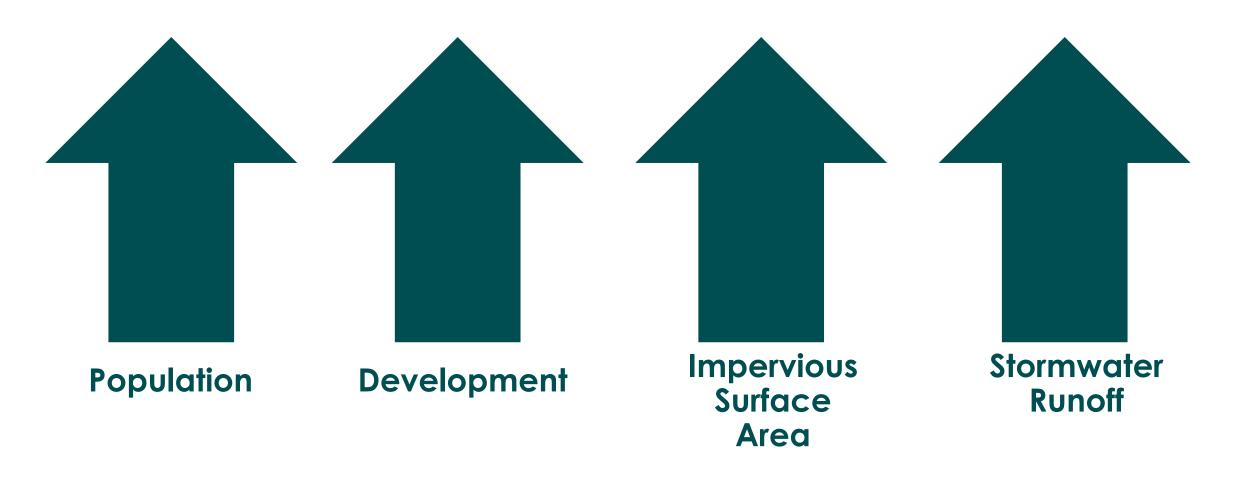
From 2010 to 2018: 37% increase in population (99,307 new residents)

5th

This made Osceola the fifth fastest growing county in the United States since 2010.

As of July 2018, 367,990 367K people call Osceola County home





Conventional Stormwater Management

Pipe to Pond Infrastructure







What is Low Impact Development?

While pipe-and-pond infrastructure directs polluted stormwater away from site, LID:

- Aims to hold and treat stormwater runoff as close to the source site as possible
- Mimics natural infiltration, detention, evaporation and filtration processes
- "Tools" used together to create a treatment train
- Can result in improved nutrient removal and smaller footprint

Low Impact Development Tools



Low Impact Development in Osceola County

- Land Development Code in Osceola County only "encourages" LID
- Opportunity to implement LID stormwater systems in new development projects



Low Impact Development in Osceola County

- Needs assessment conducted in 2018
- Barriers to adoption include:
 - Initial costs
 - Operation and maintenance
 - Resistance to change
 - No regulatory or financial incentive



Low Impact Development in Osceola County

County's Floodplain Managers wish to strengthen Land Development Code LID wording to:

- Increase implementation
- Increase county's CRS credits for stormwater management
- Receive better discounts on floodplain insurance premiums

Program Methods

Osceola County Low Impact Development Symposium:

- November 6, 2019
- Target Audience: Planners, real estate developers, engineers, decision-makers
- Address implementation barriers by providing up-to-date information and resources

Program Methods

- Six-hour free program
- In partnership with Osceola County with opening remarks by County Commissioner.
- Provided Continuing Education credits for planners, engineers, and certified floodplain managers



Program Methods – Speakers and Topics

UF faculty – Dr. Eban Bean

Overview of LID Methods

Experienced engineers -

- Dr. Elie Araj, Applied
 Sciences
 - LID Case Studies in Florida
- Dr. Mike Hardin, Geosytec
 - Quantifying Water Quality Benefits of LID



Program Methods

Panel:

- South Florida Water Management District
- East Central Florida Regional Planning Council
- Broward County local government representative
- Kissimmee Director of Parks and Recreation

Program Objectives

Knowledge Gain



Behavior Change

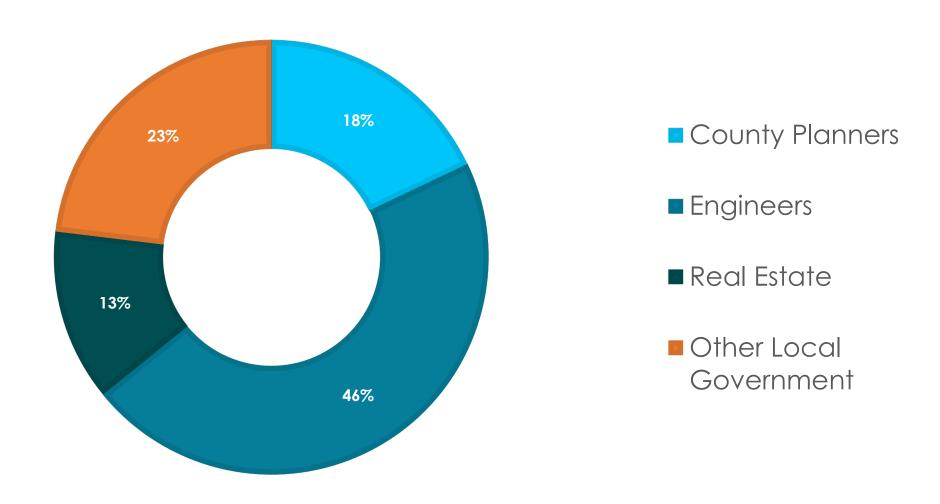


Evaluation

- Post-workshop retrospective post/pretest measured knowledge gain
- Follow-up evaluation to measure actual implementation

Results: Year 1 Attendees

PROGRAM PARTICIPANTS (N=39)



Results: Knowledge Gain

Knowledge Gain



Measured Outcomes:

Increased knowledge on:

- LID Methods
- Water quality benefits and how to quantify
- Case studies in Florida
- Maintenance
- Resources

Results: Behavior Change

Based on a 3-month follow-up Qualtrics survey:

83.3%

of respondents (n=18) used information from the workshop at their job

22.2%

of respondents (n=18) implemented LID in a new project

Conclusions

- Reached target audience
- Met knowledge gain and behavior change objectives
- Feedback on implementation barriers:
 - Short time-span for follow-up will survey again
 - Would like more information on O&M for specific LID techniques

Future Work

- Expand Program in 2020 to include neighboring counties in Central Florida
- Create an Extension Agent Working group for Low Impact Development
- Create an online learning module on LID O&M for deeper learning
- Follow up on Land Development Code in 2021

